MOUNTAIN RESCUE ASSOCIATION Webinar Series



2015 Review, 2016 Preview





Introduction

Monty Bell, **Mountain Rescue Association**



Paul Doherty, **NAPSG Foundation**

http://www.napsgfoundation.org/







Introduction

National StatesNational Pedder
Sierra Madre Search and Rescue, Esri Disaster
Response Program



Name of the Proof of the Name of the Nam





Discussion

- This is being recorded and slides will be made available
- Q&A at the End
- Email <u>mramapping@gmail.com</u>





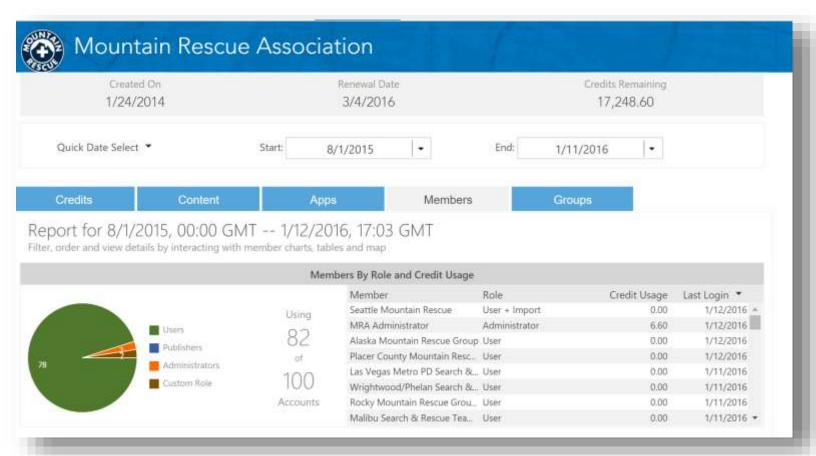
Each team has a log-in – need yours? mramapping@gmail.com



ArcGIS Online is an online, collaborative web GIS that allows you to use, create, and share maps, scenes, apps, layers, analytics, and data.

http://doc.arcgis.com/en/arcgis-online/reference/what-is-agol.htm





Each team has a log-in – need yours? mramapping@gmail.com



Outline

- 1. Review 2015 Mission Data
- 2. 2016 Data Collection
- 3. What Else Can We Do With Maps?
- 4. Questions and Answers



What Did We Learn?

COLLECTION DATA

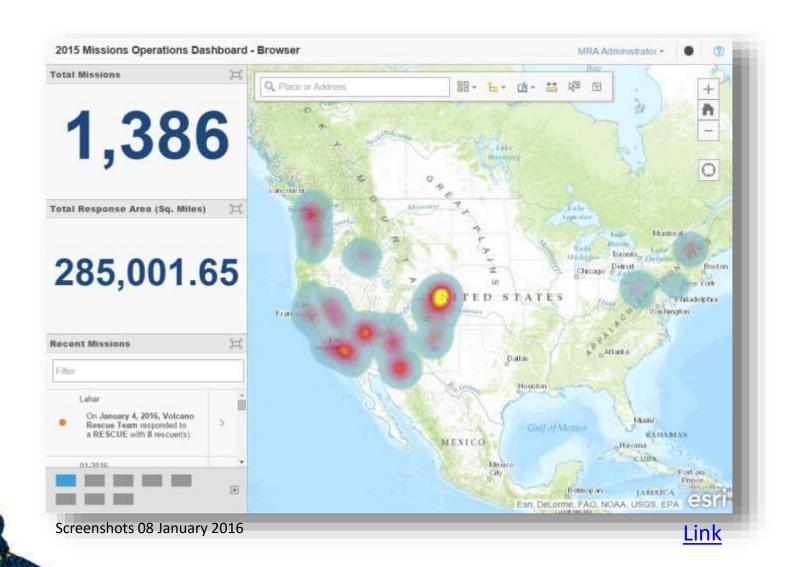


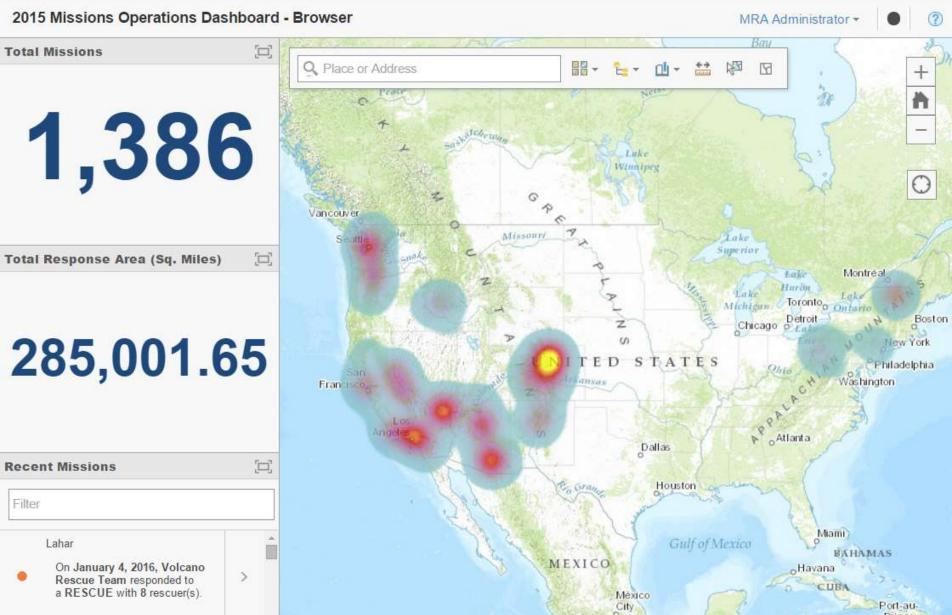
2015 Live Data

- Number of Incidents and Where
- Types of Missions, Demographics
- Number of People Rescued
- Number of Missions per Team
- Team Response Area
- Other Mission Queries (# Fatalities, Aircraft Used, etc.)



Missions Dashboard





Belmopan

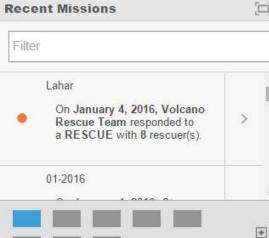
Managua

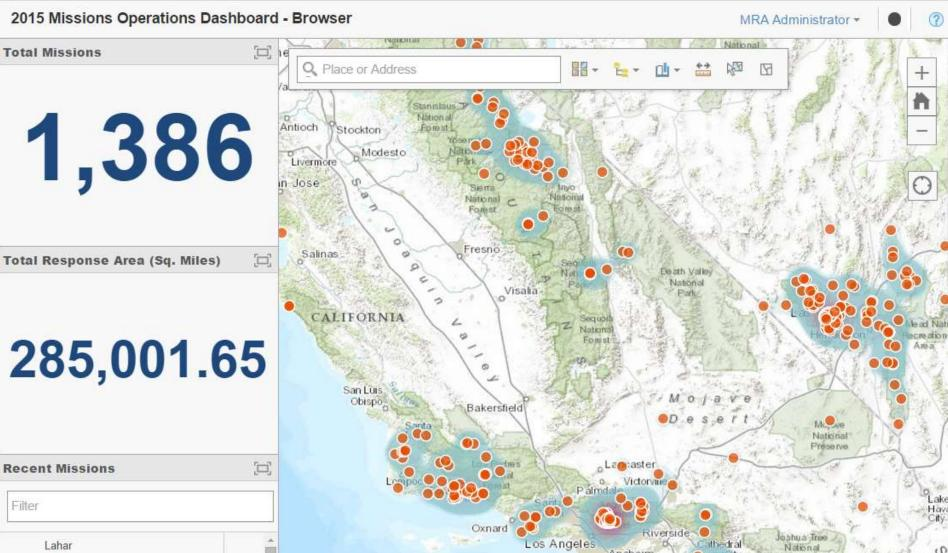
Esri, DeLorme, FAO, NOAA, USGS, EPA

Guatemala

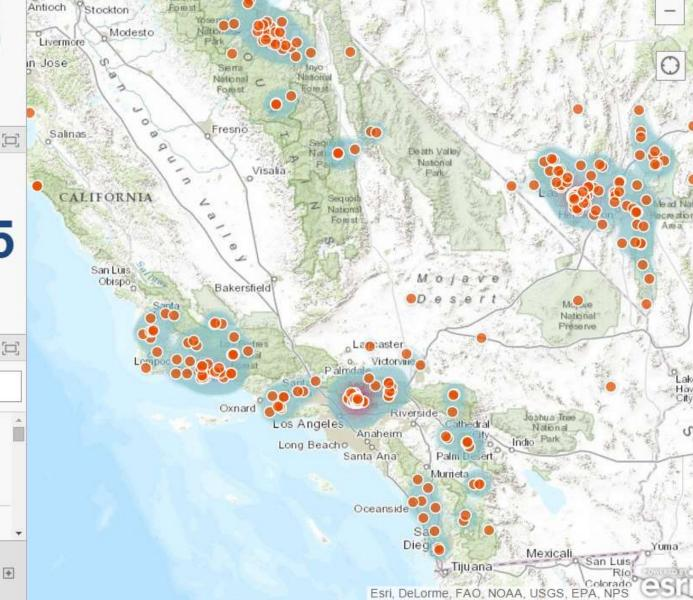
JAMATC.

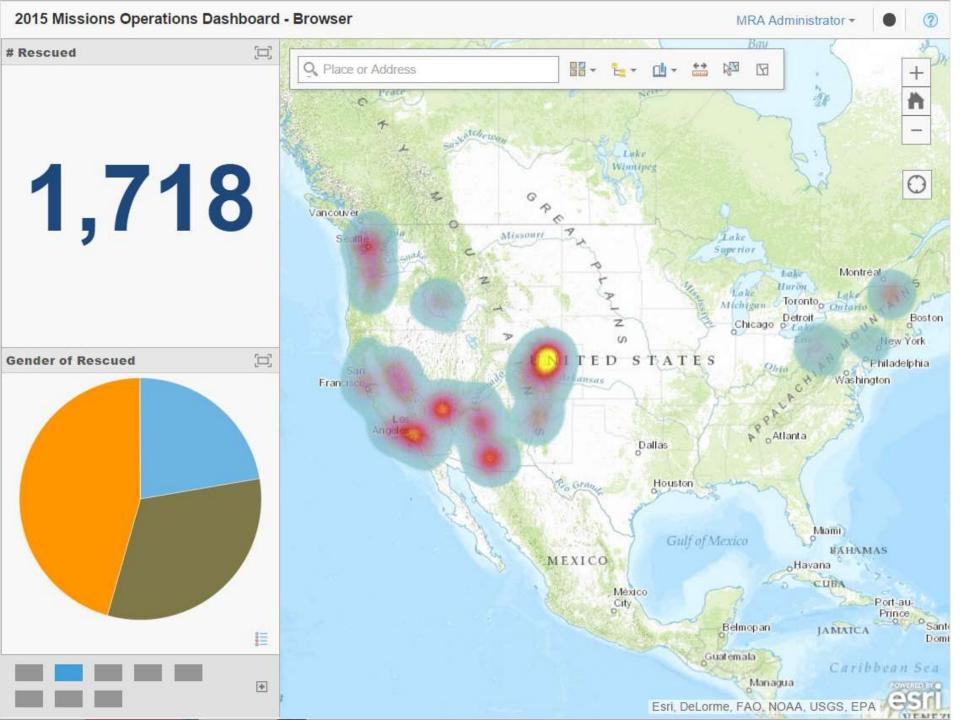
Caribbean Sea

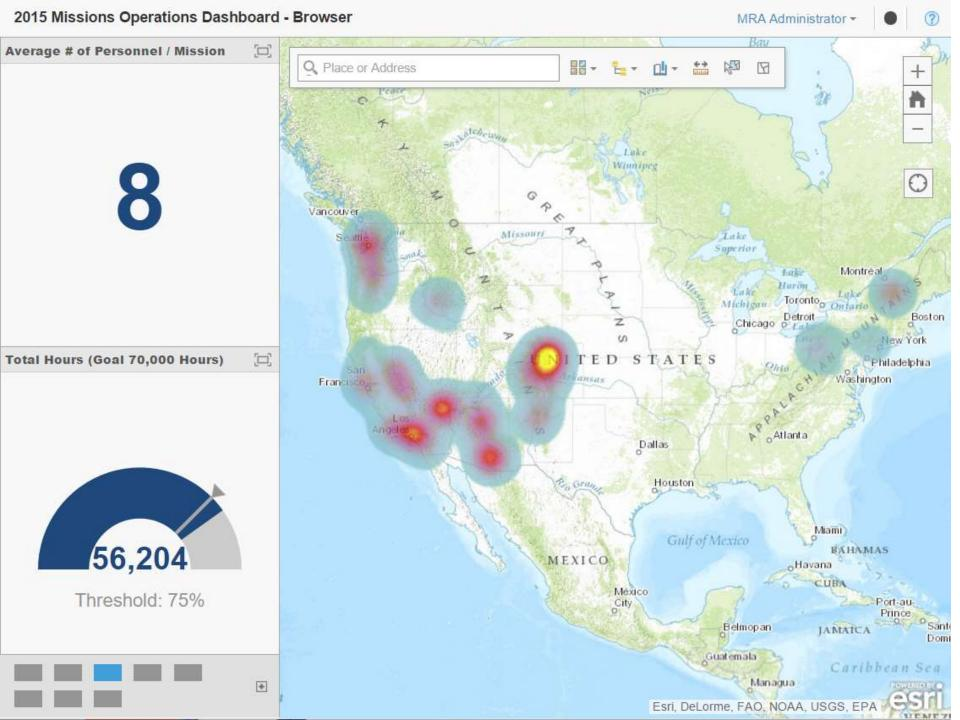


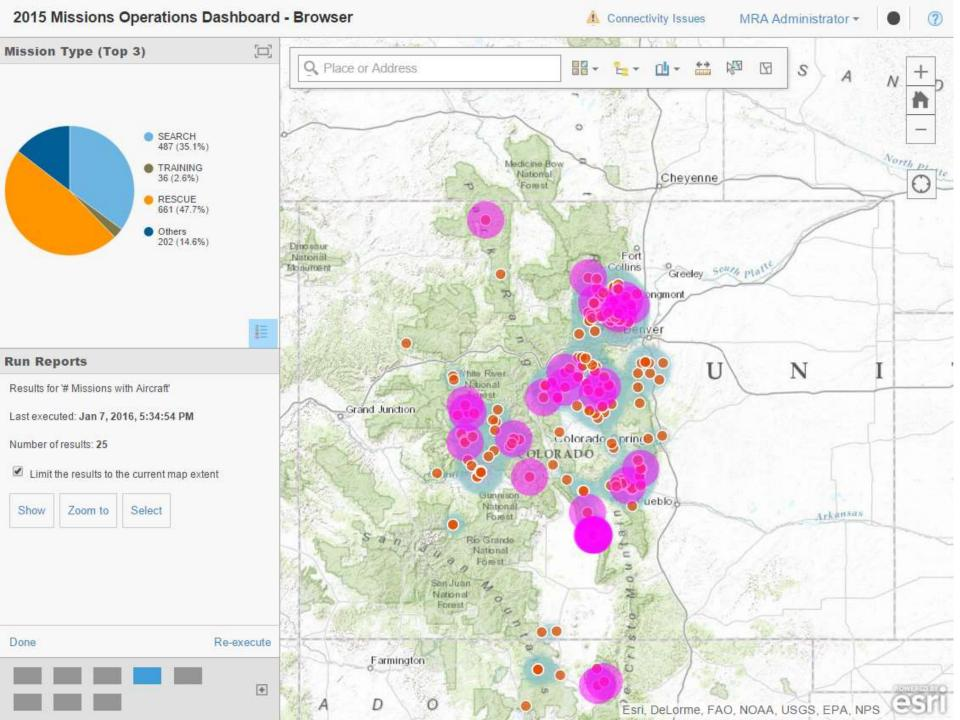










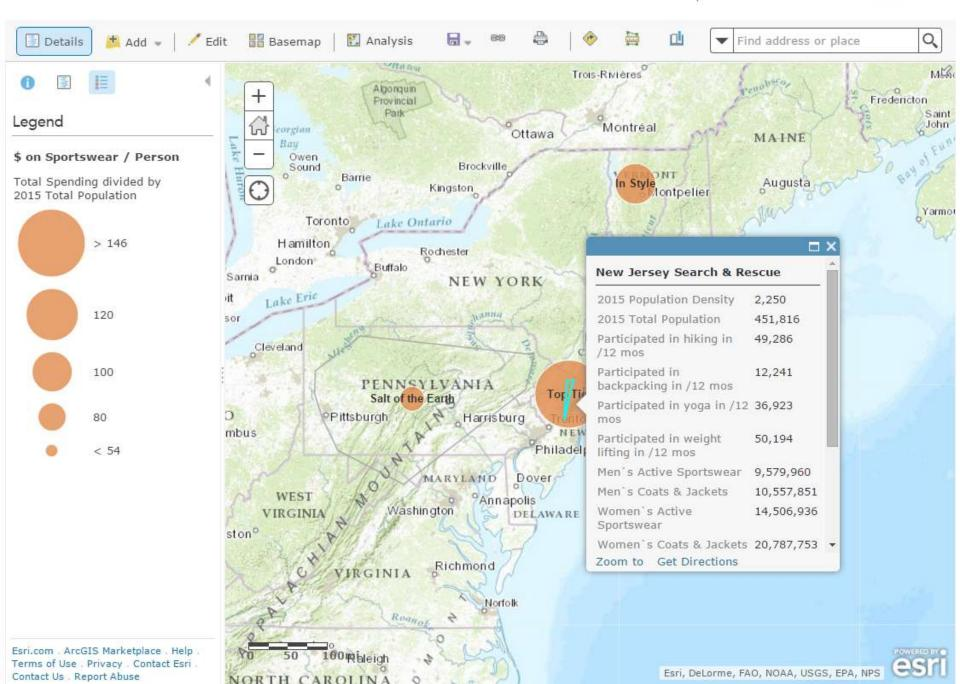


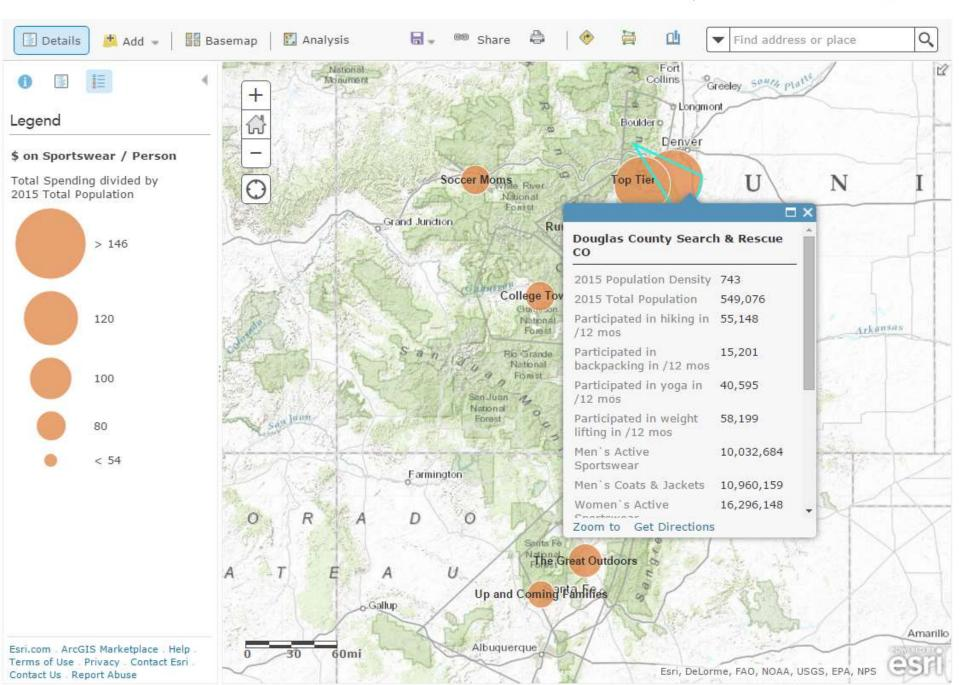


Demographics



http://www.esri.com/landing-pages/tapestry



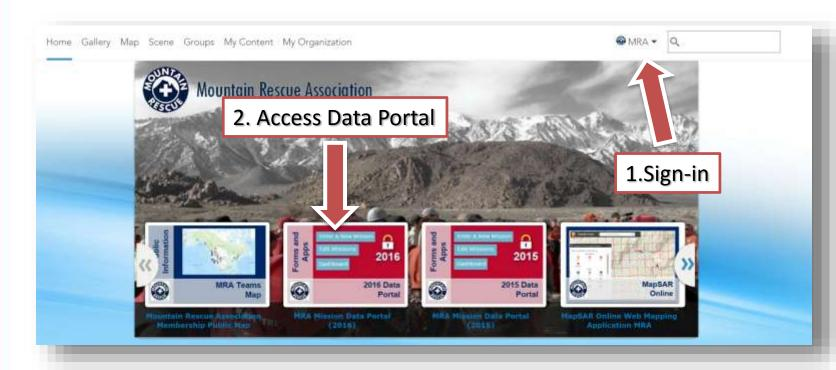




What is New? How Do I Get Started?

COLLECTION DATA





http://msar.maps.arcgis.com/home/





2016 Mission Data Portal



http://bit.ly/MRA2016Data





Missing Subject: Part I

Steve Clark was scheduled to meet his companions at Vogelsang High Sierra Camp in Yosemite National Park last night at 8 pm but never arrived. Today, at 0700h, they reported him missing. His companions said his travel plans were to hike from Sunrise to Merced Lake High Sierra Camp and stay overnight, and to then hike the following day to Vogelsang High Sierra Camp and stay the night.

EXERCISE ONLY



Missing Subject: Part I

- Age: 62
- Height: 6' 2"
- Weight: 170 lbs
- Hair: Silver
- Clothing: Blue jeans, long sleeved shirt, hiking boots, carrying an overnight pack

EXERCISE ONLY



Missing Subject: Part I

Initial Planning Point (IPP)

Last Seen at Sunrise High Sierra Camp

- NAD 1983
- UTM Zone 11
- Easting: 285811
- Northing: 4185893

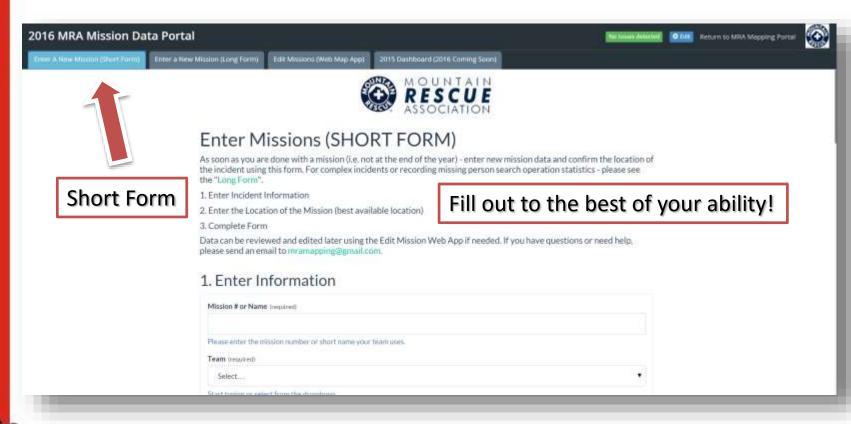
EXERCISE ONLY



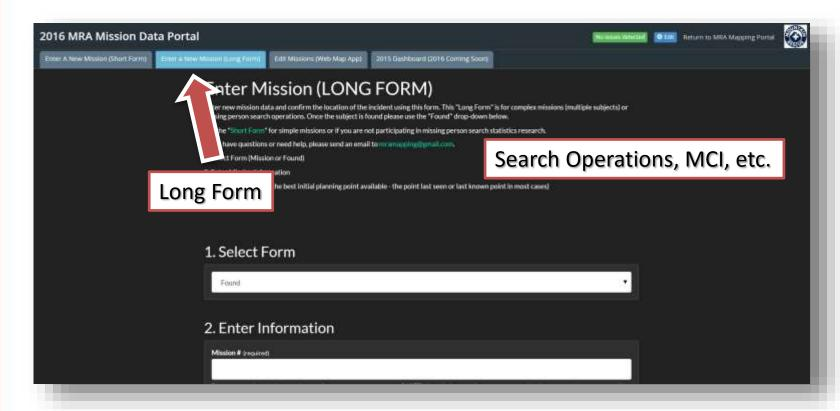
- Use the GeoForm
 - Short Form = simple incident
 - Long Form = complex incident, search operations (both the IPP and Found)













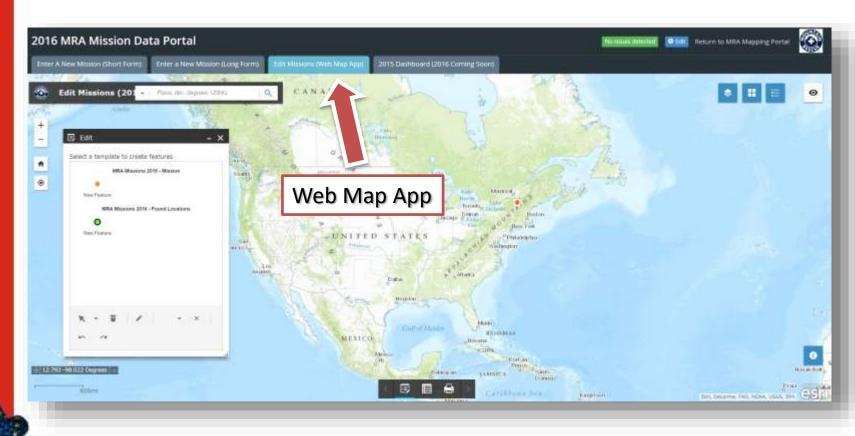
- No special characters (/,#,\$,&, etc.)
- Add attachments if needed
- Nou can always go back and entermore information or edit data...



- Use the WebApp
 - Go back and edit / review data
 - For example:
 - Out of County Response
 - 12 Rescuers
 - 3 Operational Periods (30 hours)
 - 30 X 12 = 360 hours











Read Me (click the x to close --->)



Below is a brief explanation of tools in the WebApp, click the help links to learn more about each tool. The Edit tool is open by default, so you can 1) click on one of your missions on the map and 2) edit the information or move the location by dragging the point.



Edit mission locations. Help



Open a table to see all missions Help



Print a copy of your screen. Help



Turn Layers on / off (download). Help



Change the Basemap (imagery, USGS Topo, etc). Help

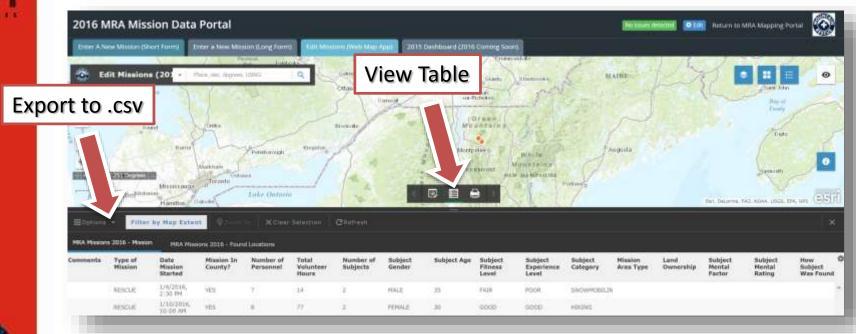


See a Map Legend. Help

Read More

This WebApp can be customized for your team. For more information please send an email to mramapping@gmail.com.







What Else Can We Do?

DOING MORE WITH MAPS



Missing Subject: Part II

- Plot the Incident Command Post at Tuolumne Meadows SAR Cache
- Hasty Assignment from the IPP to Merced Lake High Sierra Camp
- Trail blocks at nearby Trailheads

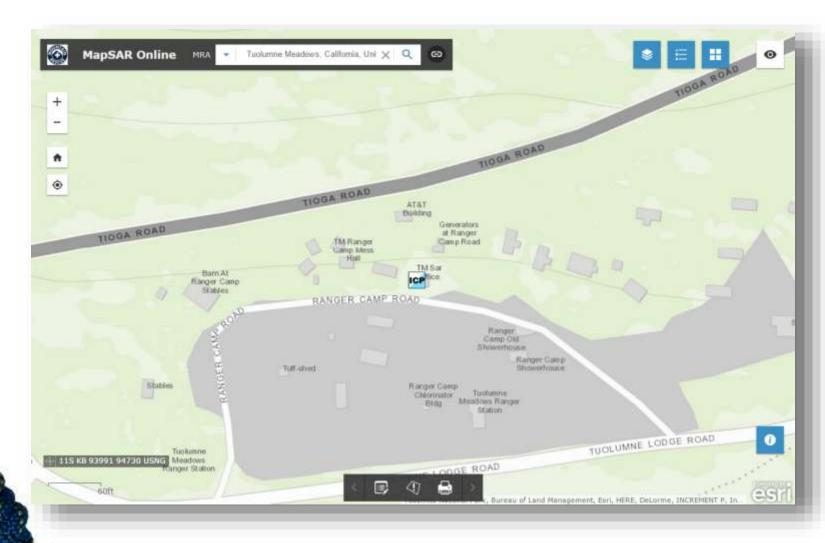
EXERCISE ONLY





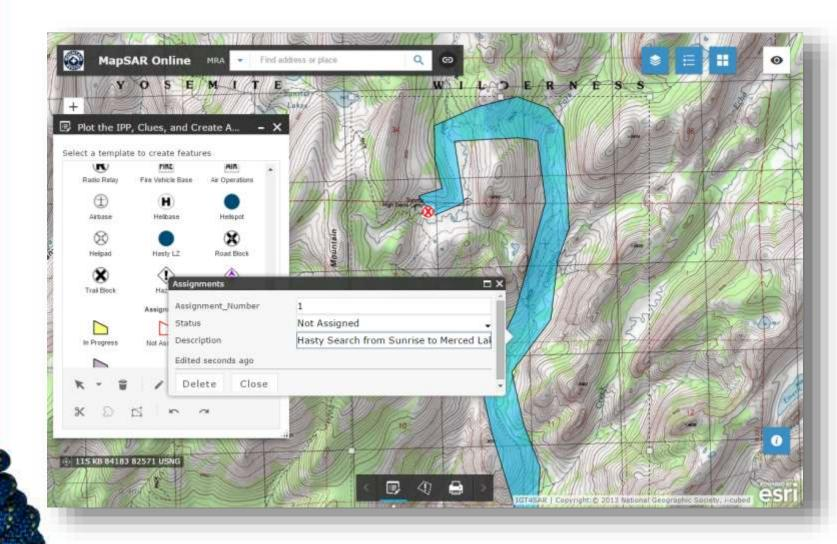




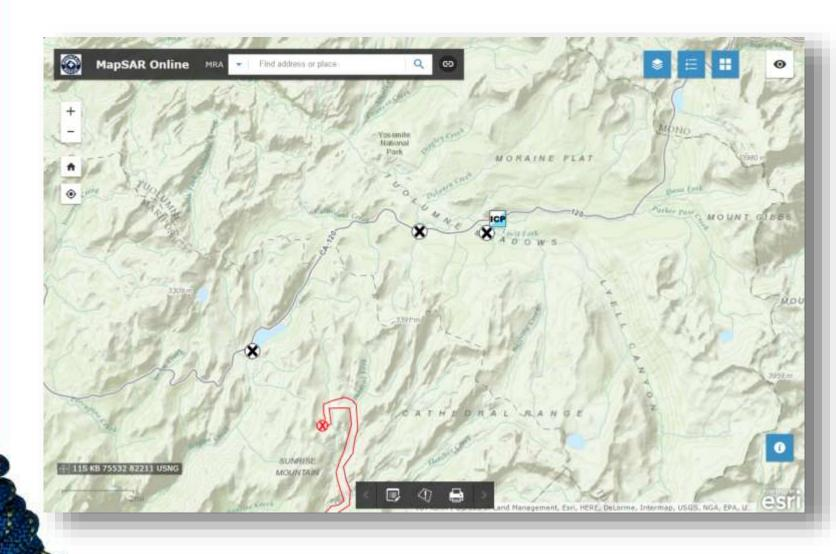














GIS

- Use the Portal to Collaborate
- Connect with Regional GIS Specialists
 - Pre-planning (maps, data, training)
 - Incident support (Assignment maps, GPS processing, etc.)
 - Spatial Analysis (POA, Cell Phone, etc).
 - Regional Leadership Teams

http://www.napsgfoundation.org/about/regional-leadership-teams/



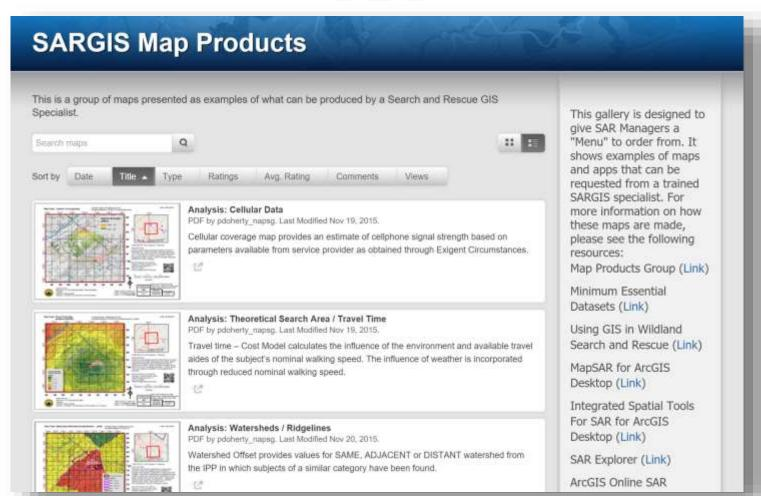
GIS





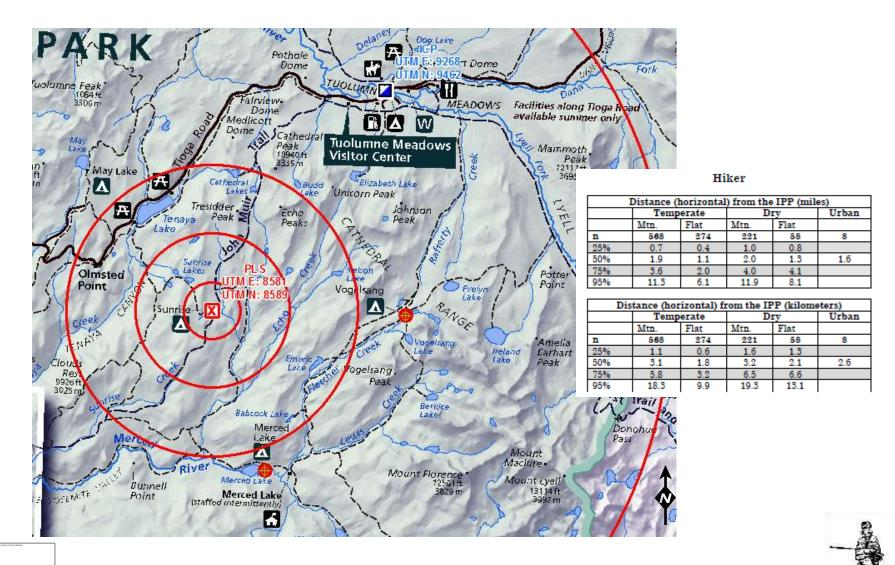


GIS

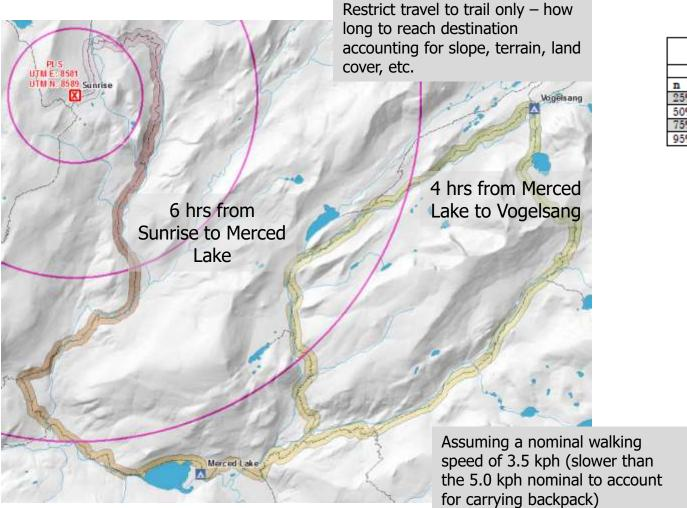


http://bit.ly/SARGISgallery

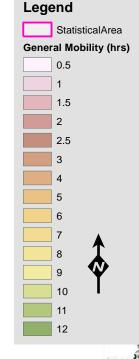
Lost Person Behavior (IPP Distance)



Terrain Analysis (Mobility-corridor)

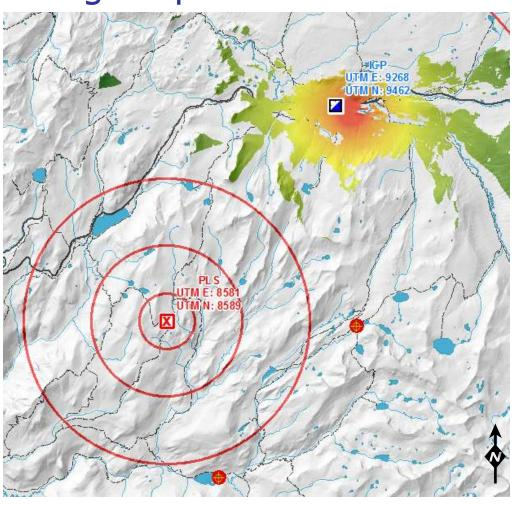


| | Mobility (hours) | |
|-----|------------------|-----|
| | Temperate | Dry |
| n | 232 | 112 |
| 25% | 0 | 4 |
| 50% | 3 | 8 |
| 75% | 6 | 12 |
| 95% | 14 | 26 |





Could the Subject Have Contacted Friends Using Cellphone?



Does the celltower at Tuolumne Meadows provide coverage within the search area?

Unlikely subject would have cell phone coverage.



Sta

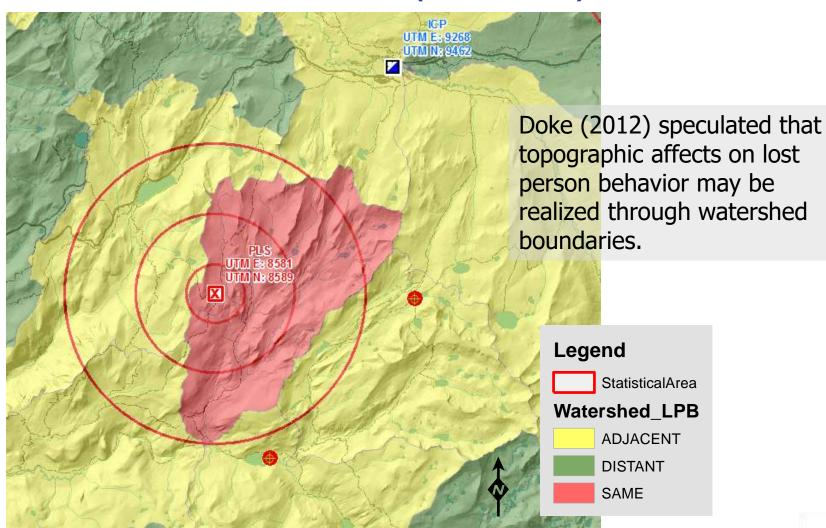
StatisticalArea

Signal Strength (dBm)
High: -33.7

Low: -94.0



Lost Person Behavior (Watershed)







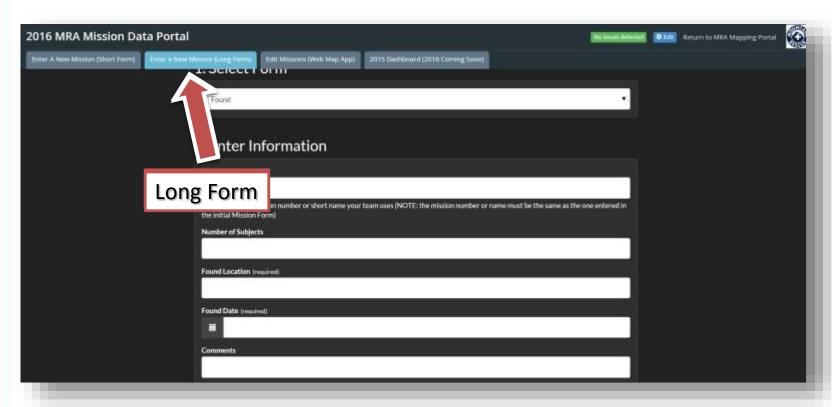
Missing Subject: Part III

- Subject Found Alive!
- Steve Clark was found cold but healthy below Vogelsang Peak
- Location: 11S KB 91694 81455

EXERCISE ONLY



Enter Data



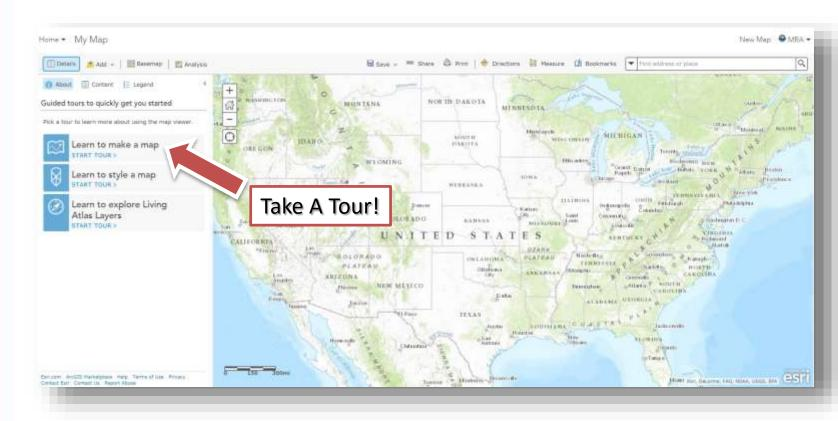


- Build A Custom Web Map App for Data Entry
- Make a Public Information Map to Show Where Your Team was Active in 2015
- Plan a Training Exercise

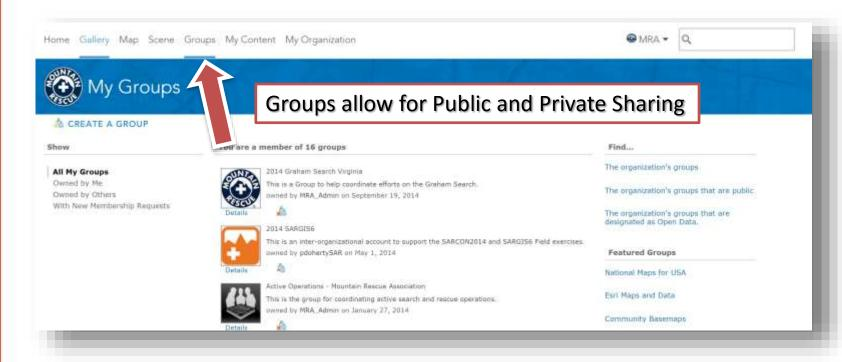




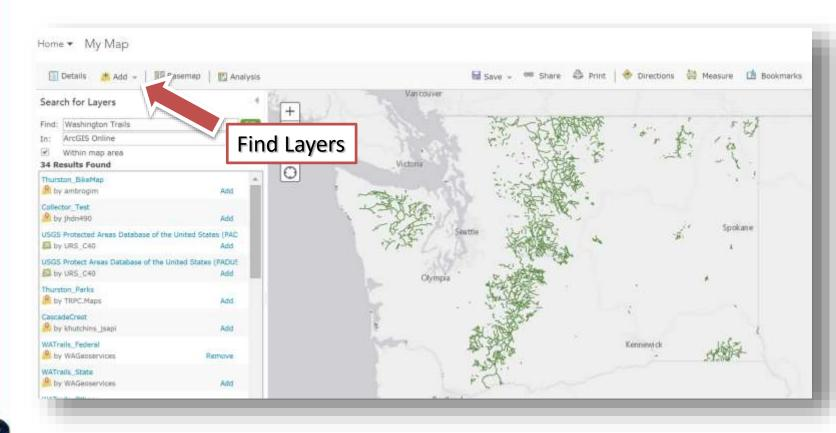




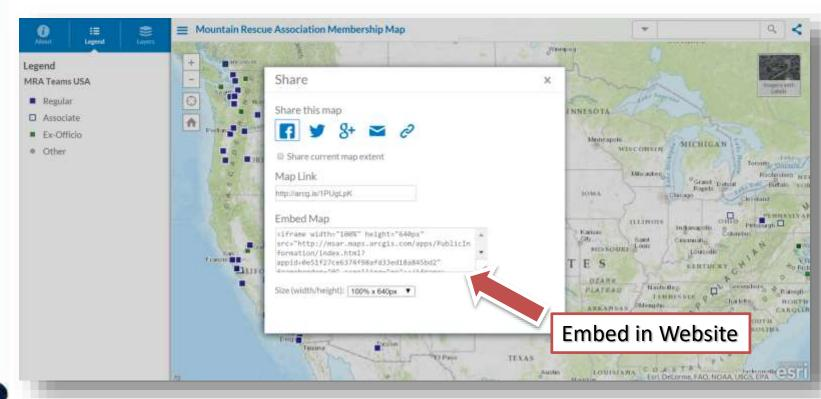
















QUESTIONS AND ANSWERS



- 1. Do I have to answer all of the questions?
- 2. What if I already collect data?
- 3. Can I export the data?
- 4. When should I fill out the form?
- 5. How do I estimate mission hours?
- 6. Where do I get help?

 mramapping@gmail.com



1. Do I have to answer all of the questions?

Short-Form = Yes Long-Form = Please

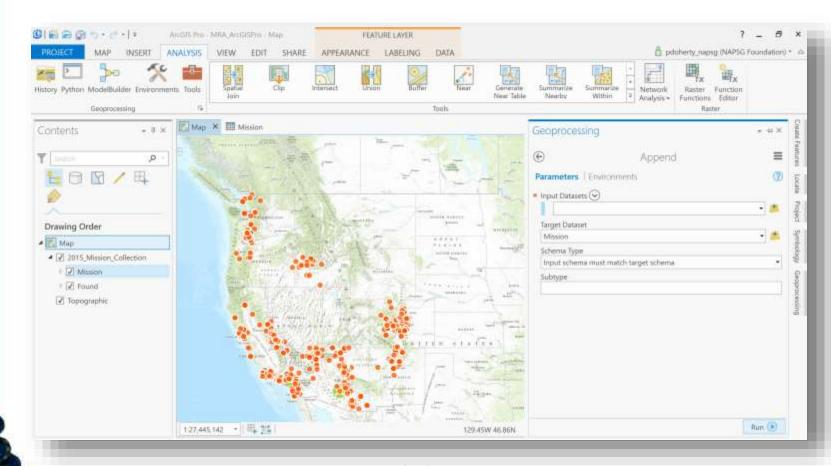


2. What if I already collect data?

We will do our best to develop a data import plan with you mramappping@gmail.com

Please consider that this is a volunteer run system and you must follow instructions closely.





ArcGIS Pro



3. Can I export the data?
Yes

The data is downloadable and has an API for .csv, .kml, .shp, .gdb, and services



4. When Should I Fill Out the Form?
As soon as possible after an incident is over. You can always go back and edit the data.

Waiting until the end of the year may be counterproductive and inefficient.



5. How do I <u>estimate</u> mission hours? # of rescuers x duration of the incident

Complex multi-operational period incident? Do your best.



6. Where do I get help?

mramapping@gmail.com



6. Where do I get help?

MRA Mapping Hangouts

2nd Tuesday of each month

1100h Mountain Time

Details TBA

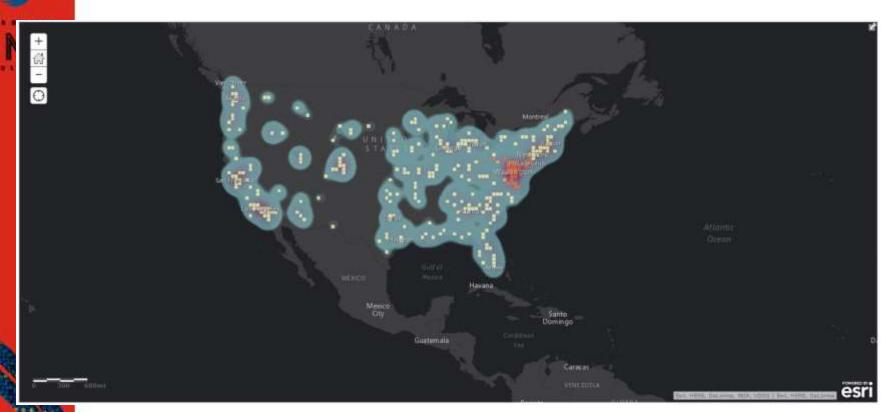


Resources

- Free Mapping Training
 - ArcGIS Online Help Documentation http://bit.ly/AGOLHelp
 - Getting Started With GIShttp://bit.ly/StartGIS
 - NAPSG Resourceshttp://bit.ly/NAPSGresources



Public Safety GIS Community



http://www.napsgfoundation.org/about/regional-leadership-teams/



Thank You

- MRA Member feedback!
- Mark Johnson from USC GIS
- MRA Mapping Volunteers
- Esri Non-Profit Organization Program